Clairemont Engaged

Clairemont Community Plan Update

Clairemont Community Plan Update Ad-hoc Subcommittee Meeting #5 May 15, 2017



WHAT IS THE SCHEDULE?



WHAT IS THE SCHEDULE?

- April Workshop #1
- May Workshop review and input
- June Opportunity areas and urban design
- June Planning Commission Workshop #1
- July Workshop #2
- Aug-Dec Plan Components
- Sept-Oct Identify land use scenarios
- Oct Workshop #3/Open House
- Nov Refine land use scenarios
- Dec Draft Plan

Existing Conditions & Opportunities Workshop Debrief

CPU Purpose





Land Use





Mobility




Health &Active Transportation



How can the community of Clairemont meet the City's goals for sustainability?

- Get community groups together
- Require new development to be energy efficient
- Develop incentives to encourage participation in sustainable practices
- Improving biking environment and transit-oriented development
- Encourage alternative forms of transportation: bicycling, trolley, shuttle, better sidewalks, and more street trees
- Maintaining existing character
- Retain small scale, low-density and reduce traffic





POSTER BOARD 1: Where are other potential areas for growth, development, and revitalization?

- Duplex areas to the south and west of Clairemont Town Center
- Mesa College opportunities for housing and transit
- Bay Park Central area for neighborhood gathering space
- Morena Boulevard Area No apartments, just restaurants, public space, coffee shops, stores, etc.
- Townhome development along Clairemont Drive between Balboa Avenue and I-5





POSTER BOARD 1: What opportunities would like to see more of in the community?

- More senior housing
- Pedestrian orientation along major commercial streets and from residential areas to commercial/shopping centers
- More transit transit first before density. Need connector routes and shuttles
- Mixed-use development along Morena Blvd across from Costco
- City Operations Yard Park/overlook or pedestrian-bike bridge
- Pedestrian-bike bridge to Mission Bay
- Trolley station at Jutland Drive





POSTER BOARD 2: What other opportunities do you see for the community ?

<u>Results</u>

Responses focused around a need for more walkability

- Town Square/Shopping Centers
- Access to stores
- Neighborhoods
- Reinforced by canyons and open space
- Safer pedestrian and bike access
- Widen Balboa Ave for proper bike and ped paths





POSTER BOARD 2: Are there area that could benefit through the use of development incentives for public benefits?

<u>Results</u>

Responses focused around a need for more public spaces

- Pocket Parks
- Dog parks
- Public space at the intersection of Clairemont Drive and Balboa Avenue







POSTER BOARD 2: What would like to see remain in the community?

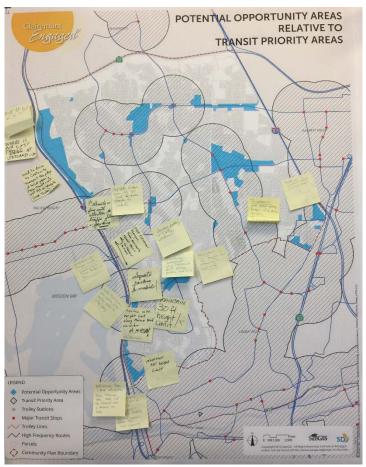
- Single family homes with yards
- Open space, parks, canyons, and trails
- Historical land marks, distinguish Mid-Century Modern Architecture
- Maintain 30-foot height limit
- No additional people and dwelling units
- Small community feel
- No change



MAP: Potential Opportunity Areas Relative to Transit Priority Areas

<u>Results</u>

- Safe pedestrian/bike access via bridge to Mission Bay and dedicated access to/from trolley
- Adequate parking for residents and trolley
- Missing trolley station at Jutland Drive
- Maintain 30 foot height limit
- Access to trolley difficult due to steep elevation in Bay Park



SD

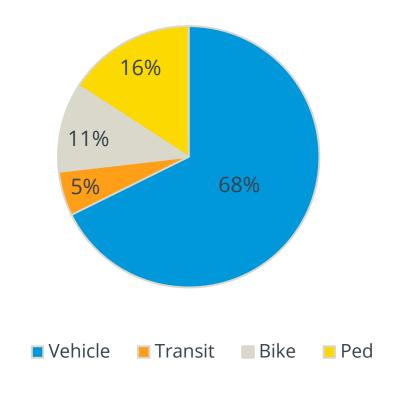


- Commuting Questionnaire
 - How do you currently commute within the community?
 - Which other mode of travel are you willing to try?
 - What would encourage you to use another mode of travel?
- Results
 - 68% currently commute using a vehicle (Some indicated carpool)
 - 41% are willing to try transit (trolley or bus)

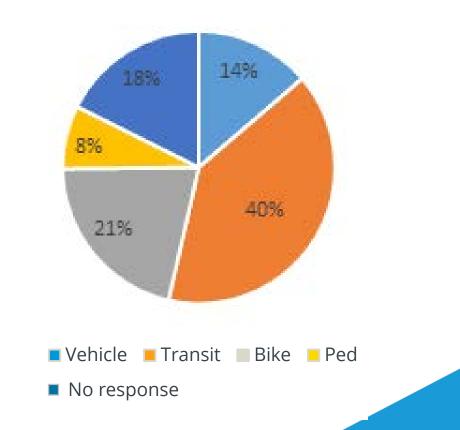




How do you currently commute to work/school, within the community?



Which other mode of travel Are you willing to try?







Top ranked improvements to encourage travel by another mode of transportation:

- On-demand Shuttle Service
- Improved bike facilities
- Access to Trolley Station
- Shuttle Service









Mobility – Issues and Opportunities Map

Issues and Improvements mentioned include:

- Ped/Bike connections to Mission Bay
- Concern of single SB lane along Morena Boulevard
- Addition of bicycle facility connections to Pacific Beach, Rose Creek Trail, Rose Canyon Bike Path, Clairemont Drive
- Gaps in bike network along Balboa Avenue and Clairemont Mesa
- Missing sidewalks southern portion of community
- Transit improvements (bus pull out) & Opportunity for transit center (Clairemont Town Center & Genesee Plaza)





MAP 1 : Where do you want new parks?

- Bay Park Area (highest # of dots)
- Under SDG&E transmission lines
- Joint use schools
- Trailheads





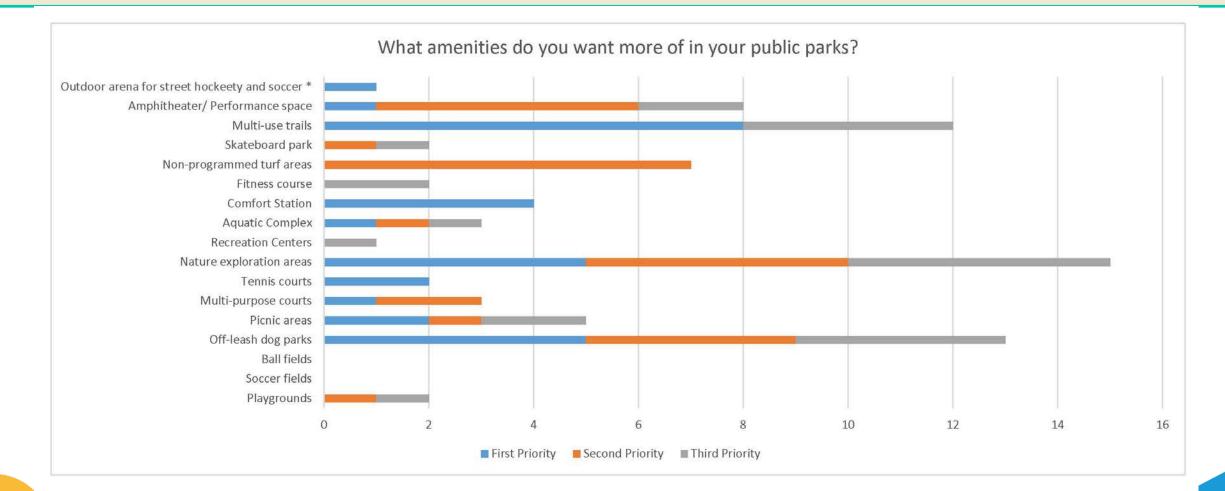
POSTER BOARD 1 : What amenities do you want more of in your public parks?

- Nature exploration areas
- Off-leash dog parks
- Multi-use trails
- Amphitheater/ Performance space
- Non-programmed turf areas






POSTER BOARD 1 : What amenities do you want more of in your public parks?



MAP 2 : What trails do you use for recreation and which trails do you want to see improved?

- 28 votes Tecolote Canyon trails
- 18 votes Marian Bear trails
- 7 votes SDG&E Transmission line trails
- 3 votes Stevenson and Ogalala trails



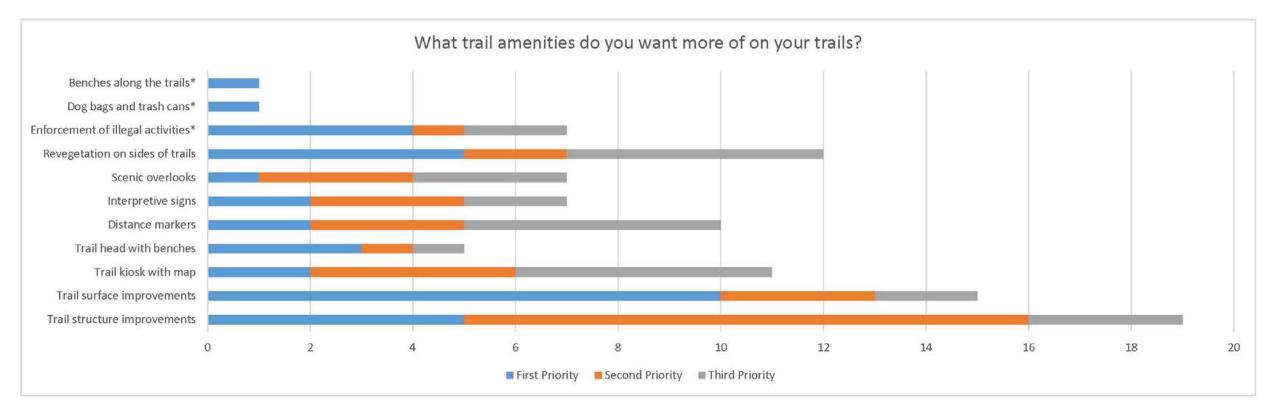


Poster Board 2 : What trail amenities do you want more of on your trails?

- Trail structure improvements
- Trail surface improvements
- Revegetation on sides of trails
- Trail kiosk with map
- Distance markers



Poster Board 2 : What trail amenities do you want more of on your trails?





MAP 3 : What areas of Mission Bay Park do you use for recreation?

<u>Results</u>

- 36 votes East Mission Bay
- 12 votes DeAnza Cove
- 16 votes Fiesta Island
- 10 votes South Shores
- 11 votes Crown Point


Total Votes: 85





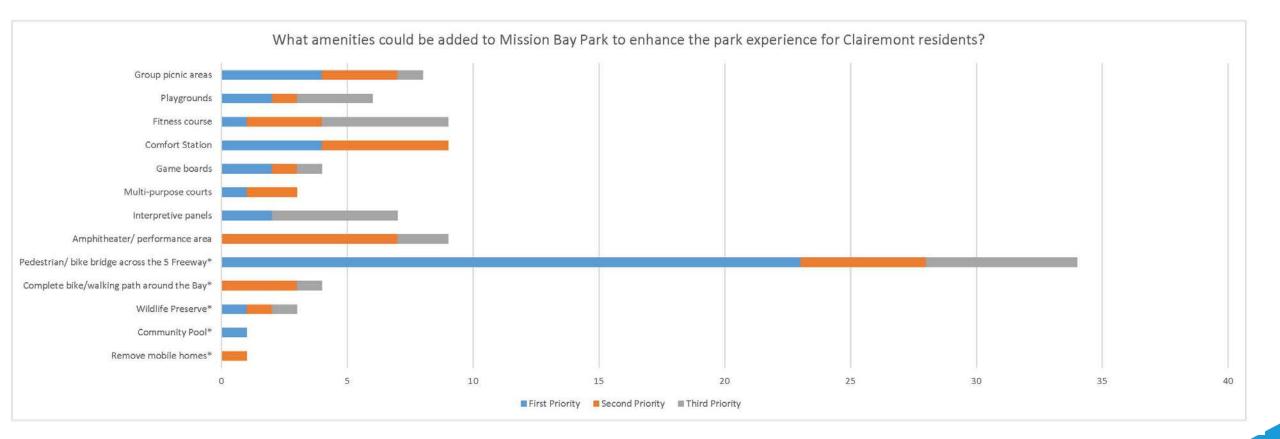
Poster Board 3 : What amenities could be added to Mission Bay Park?

- Pedestrian / bicycle bridge across the 5 freeway
- Fitness course
- Comfort Station
- Amphitheater/ performance area





Poster Board 3 : What amenities could be added to Mission Bay Park?







- Online Engagement Activity #2 Parks this week
- Planning Commission Workshop scheduled June 8th
- Next Subcommittee Meeting Tuesday, June 13th
- Workshop #2 Urban Design for Opportunity Areas late July



HOW CAN I GET INVOLVED?



Visit www.clairemontplan.org

Contact Us

Marlon I. Pangilinan mpangilinan@sandiego.gov (619) 235-5293

